INSTITUTE OF GEOGRAPHY

Russian Academy of Sciences



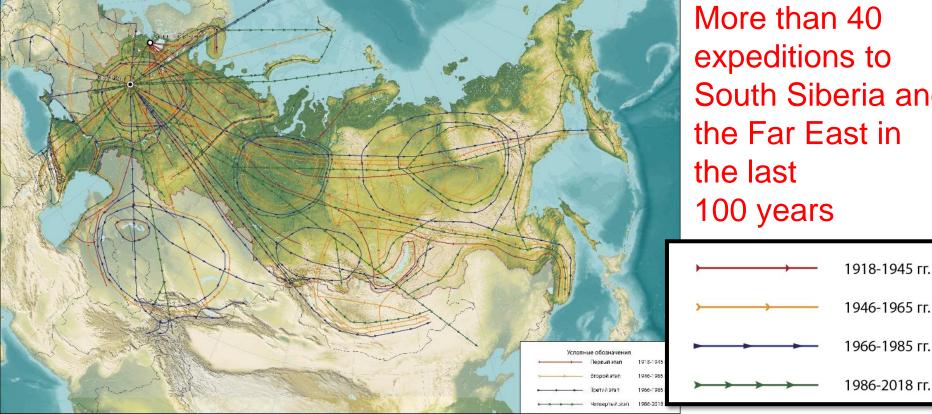
Founded in 1918

Monitoring and mapping of land degradation processes: multiscale monitoring. The Case of Russia.

Medvedev Andrey

Head of cartography and remote sensing department IG RAS


NEASPEC. Expert group meeting




More than 40 expeditions to South Siberia and the Far East in

UN convention on Climate Change

Contribution to IPPC Assessment reports







UN Convention on Climate Change


- Sixth IPPC assessment report
- Special Report on the Ocean and Cryosphere in a Changing Climate (SROSS) Special Report on the Ocean and Cryosphere in a Changing Climate

Fourth Lead Author
Meeting for Special
Report on the
Ocean and
Cryosphere in a
Changing Climate

United NationsClimate Change



UN Convention on Climate Change



Scientific contribution to national reporting:

Second Roshydromet assessment report on climate change and its consequences in Russian Federation, 2014




UN Convention on Biodiversity

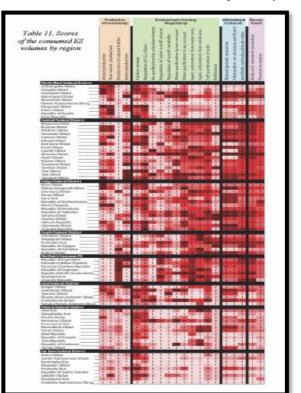


Fifth National Report, 2014



Environmental accounting (ecosystem services – national report)



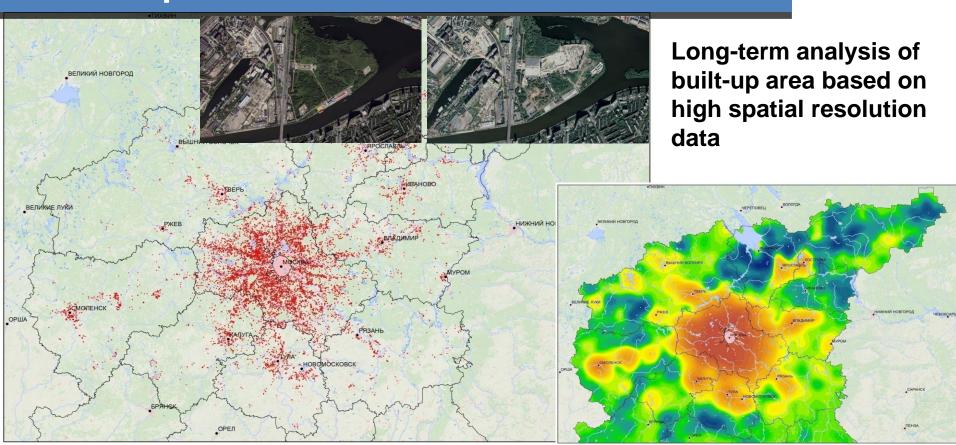


Institute of Geography, Russian Academy of Sciences Main topics

Main risks of land degradation:

- **≻Built-up areas**
- ➤ Water table rise / drying of land surface
- ➤ Arable lands degradation (abandoned lands and degraded rangelands)
- > Forest and steppe fires
- **≻** Deforestation
- > Desertification
- ➤ Degradation of **soil and vegetation**.

Institute of Geography, Russian Academy of Sciences **Built-up areas**



Institute of Geography, Russian Academy of Sciences Forest and steppe fires

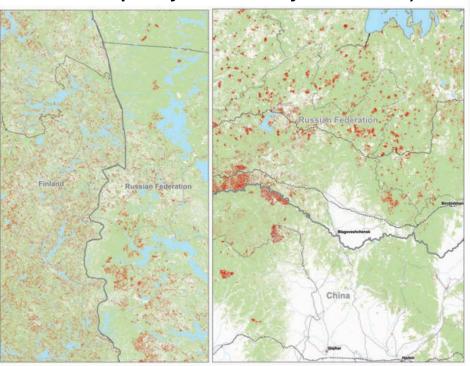
Analytical system VEGA-science (sci-vega.ru developed by the Academy of Sciences) **Automated fire** FIRE INFORMATION FOR RESOURCE monitoring **MANAGEMENT SYSTEM (FIRMS) - 4775513** system objects on the territory of the Russian «Fire map» Federation for 20 years. (fires.ru)

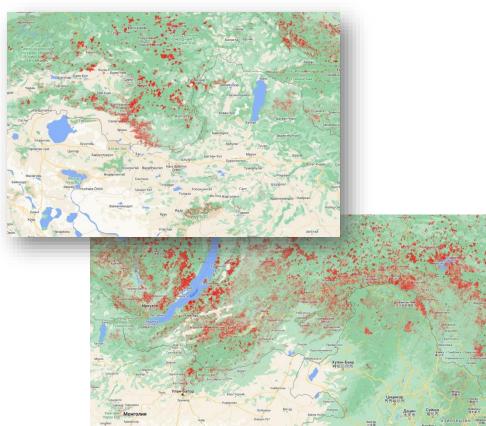
Institute of Geography, Russian Academy of Sciences Forest and steppe fires

Typing and identification **Classification of objects** Стокгольм Хельсинк ЕКАТЕРИНБУРГ ЧЕЛЯБИНСК Вильнюс Вильнюс Минск АТЫРАУ Кишинев

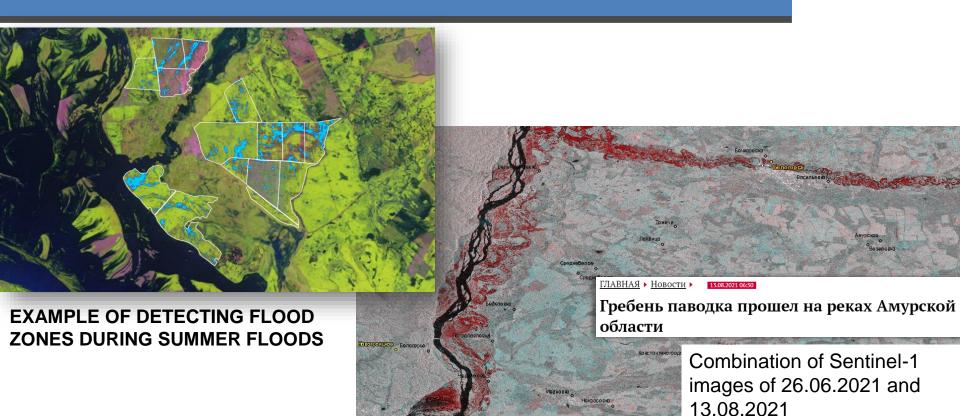
Institute of Geography, Russian Academy of Sciences **Deforestation**

Analytical system VEGA-science (sci-vega.ru - developed by the Academy of Sciences)





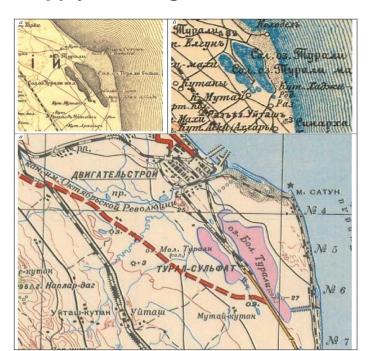
Institute of Geography, Russian Academy of Sciences Water table rise




Flooded areas - red

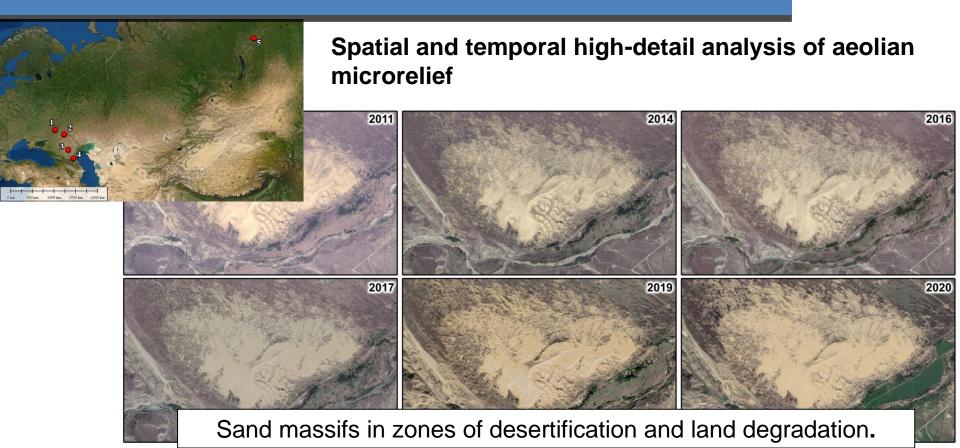
Institute of Geography, Russian Academy of Sciences Water table rise

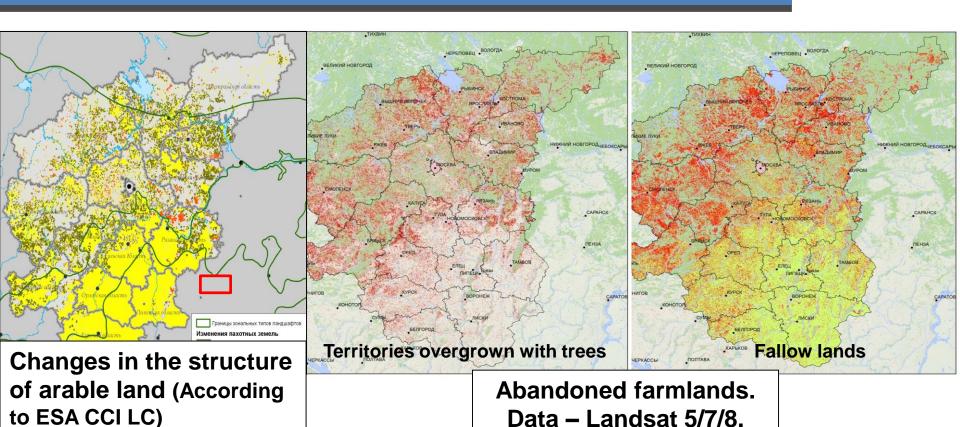
Monitoring of water bodies responsible for water supply and irrigation



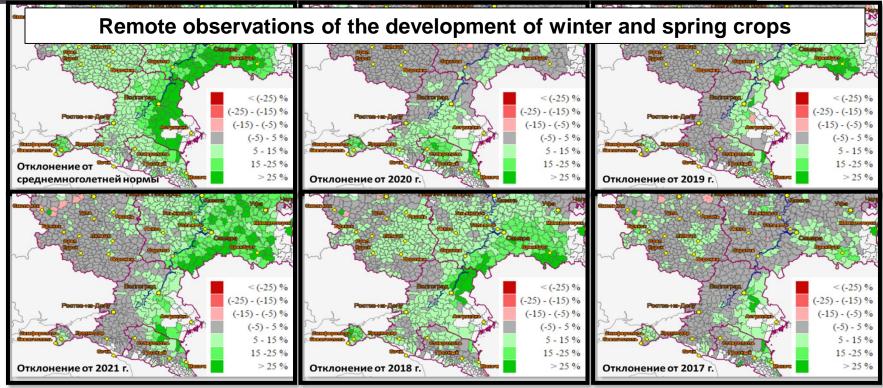


Institute of Geography, Russian Academy of Sciences Descrification





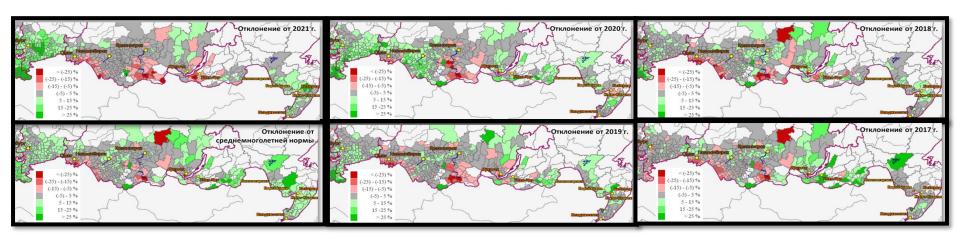
Institute of Geography, Russian Academy of Sciences Vegetation monitoring



Regional deviations of NDVImax of winter crops in 2022 from average annual values and NDVImax values of the last 5 years

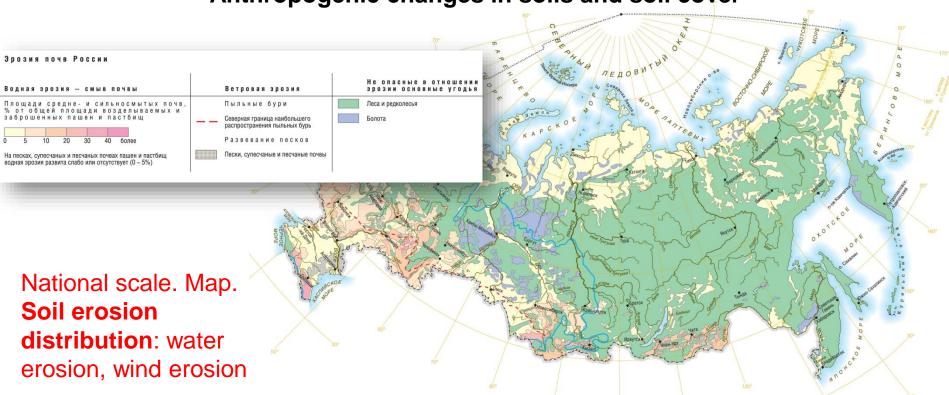
Institute of Geography, Russian Academy of Sciences Vegetation monitoring

Remote observations of the development of winter and spring crops

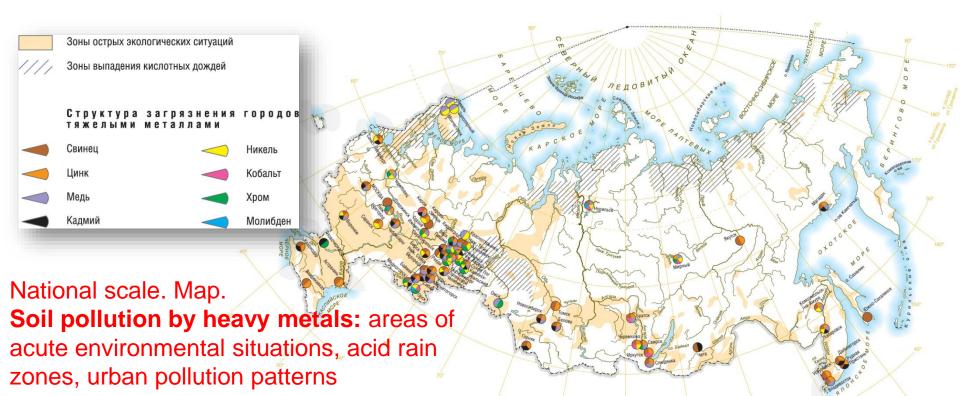


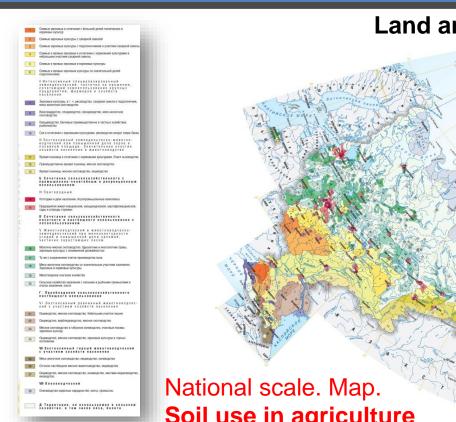
Regional deviations of NDVImax of winter crops in 2022 from average annual values and NDVImax values of the last 5 years

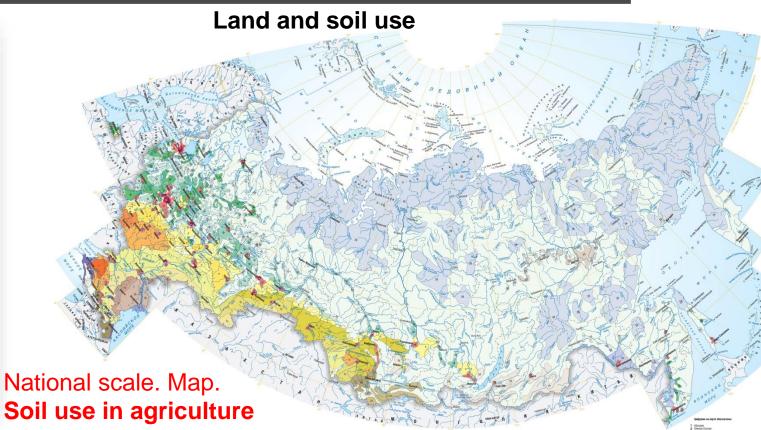
Anthropogenic changes in soils and soil cover

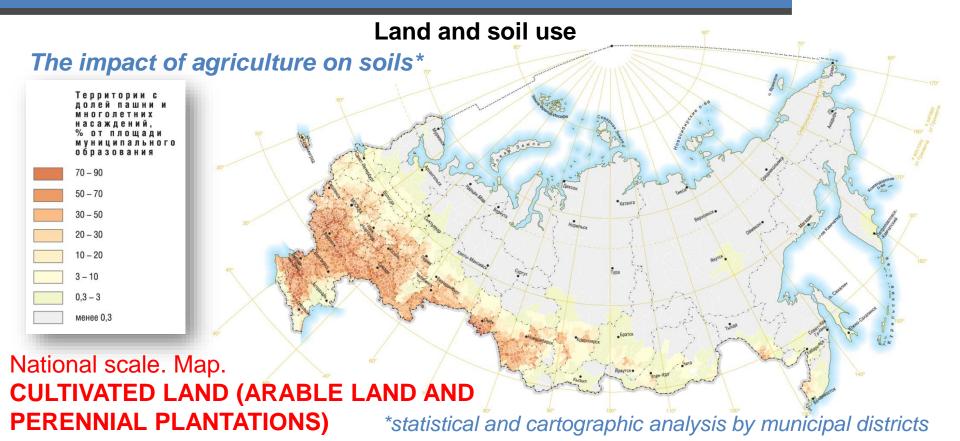


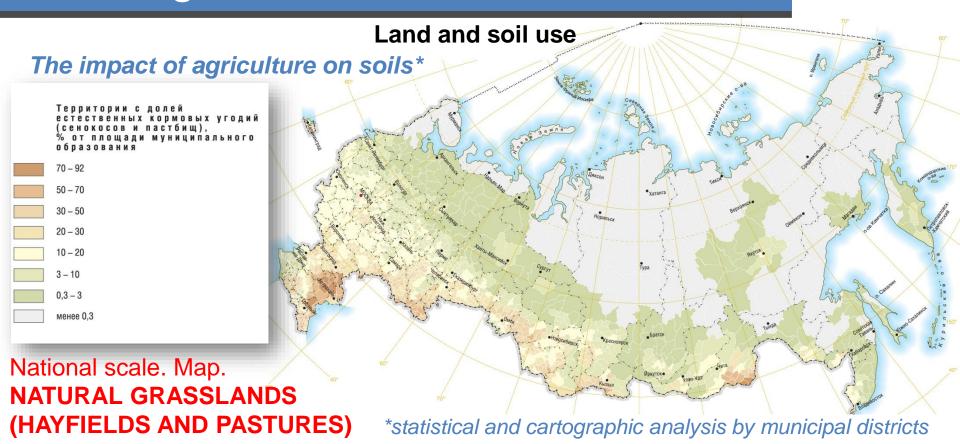
Anthropogenic changes in soils and soil cover

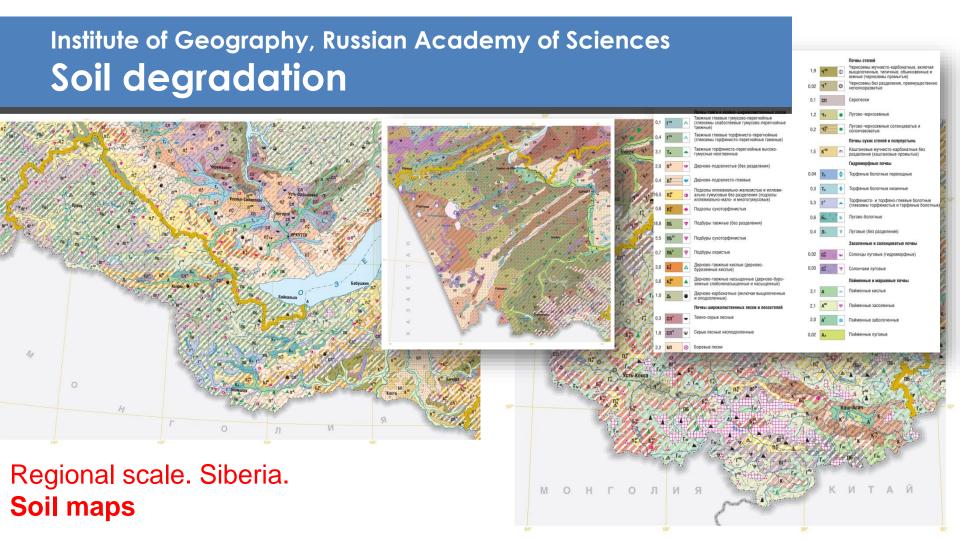








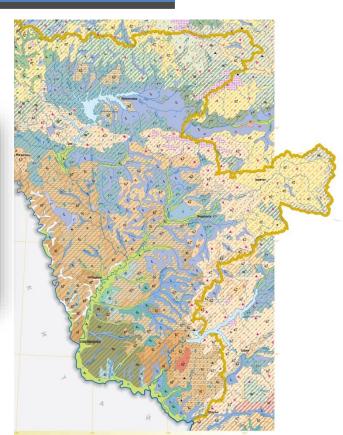






Regional scale. Far East. **Soil maps**





Institute of Geography, Russian Academy of Sciences Protection of soils and soil cover

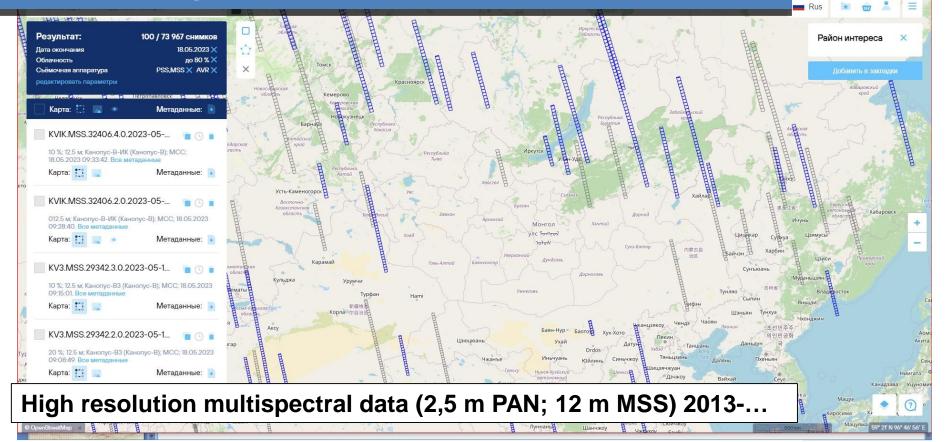


Institute of Geography, Russian Academy of Sciences DATA AVAILABILITY

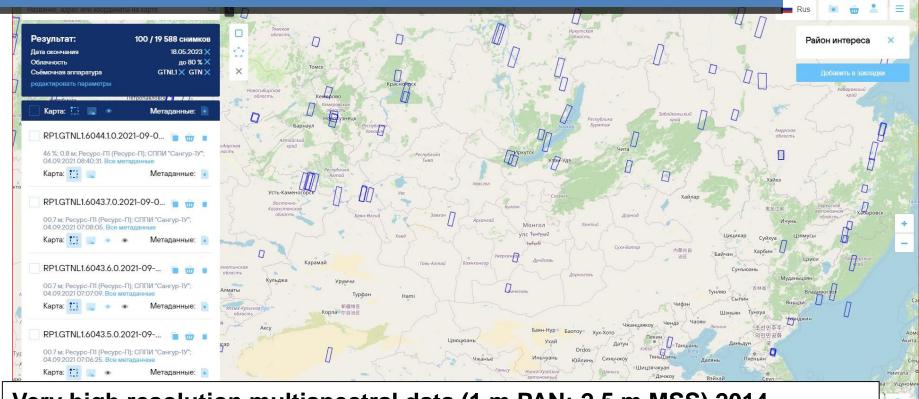
Remote sensing data:

- Aerial photos from the unique archive of Institute of Geography
- High and very high resolution multispectral data from Russian satellites (Kanopus V, Resurs P)
- Photo imagery from Int. Space Station (ISS)
- Very high resolution multispectral data from Planetscope (CubeSAT)
- Open middle resolution multispectral and radar data of greater coverage (Landsat, Sentinel)

Institute of Geography, Russian Academy of Sciences Coverage of Kanopus-V data



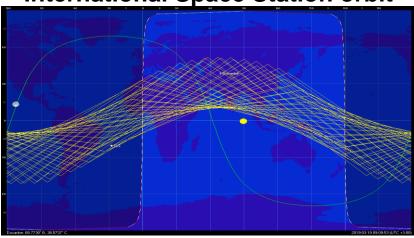
Institute of Geography, Russian Academy of Sciences Coverage of Resurs-P data



Very high resolution multispectral data (1 m PAN; 2,5 m MSS) 2014-...


Institute of Geography, Russian Academy of Sciences
Imagery from ISS (Int. Space Station)

International Space Station orbit

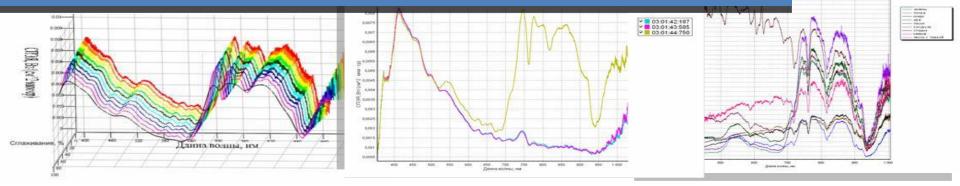


High-resolution RGB images (2-15 m) 2001- ...

"Hurricane" project with RKK "Energy"



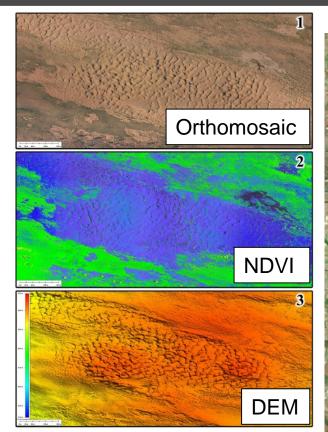
Institute of Geography, Russian Academy of Sciences
Imagery from ISS (Int. Space Station)

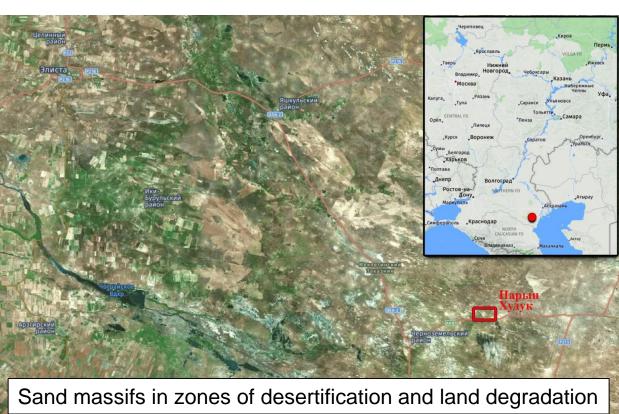


"Hurricane" project with RKK "Energy".
Spectral images.




Institute of Geography, Russian Academy of Sciences Local survey. UAV monitoring






Institute of Geography, Russian Academy of Sciences Local survey. Ground control

Ground surveys and monitoring of individual sites



Sand massifs in zones of desertification and land degradation



Institute of Geography, Russian Academy of Sciences
THE END

Thank you for your attention and time....

a.a.medvedeff@gmail.com